14 JUIN 2016

1^{er} rendez-vous Collectivités viables

REFAIRE LA VILLE SUR LA VILLE

#rendezvousCV

#20ansVenV

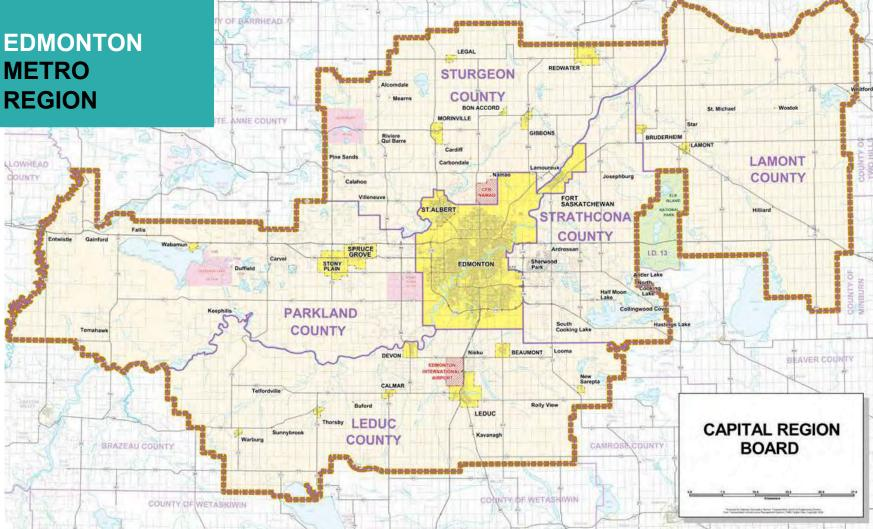


EVOLUTION

PETER OHM, RPP/MCIP, Chief Planner, City of Edmonton **@PlanEdmonton**

Edmonton

EDMONTON METRO REGION



SMORY LARE COUNTY

ABOUT EDMONTON





POPULATION

877,926



POPULATION

DENSITY

1,186/km²





DWELLINGS **348,672**

AVERAGE AGE **36**



GDP \$112.2 BILLION



TEMPERATURE

RANGE

-20C to 30°C

* Ge

FLAT LAND

& ROLLING

HILLS

2

LAND AREA 684 sq km

EVOLVING INFILL in Edmonton.

al al

URBAN SHIFT



PEOPLE-CENTERED DESIGN

WHERE WE CAME FROM

R

IMMIGRATION: DRIVING GROWTH

70% of Canada's population growth comes from immigrants



CONTINUAL CONVERSATION





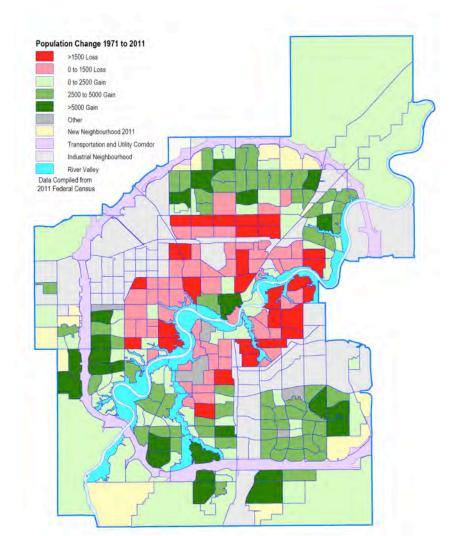
FIRST GENERATION CITY

EDMONTON: FASTEST GROWING CANADIAN CITY FOR LAST FIVE YEARS



Where we are **TODAY**

73,000 population loss 1971-2011




2004-2014

165,000 more people

22,660 more hectares of land



Shaping Edmonton's URBAN FORM



TARGET:

25%



neighbourhoods are growing inwards through infill opportunities as remnant vacant lots are developed.

VISIBLE CHANGE



HOUSING DIVERSITY



HOUSING TRENDS



WHAT WE DID AND HOW WE DID IT

COMMUNICATION

- 1 Communications strategy
- 2 Infill website
- 3 Online visualization tool
- 4 Signs on building sites
- 5 Good Neighbour Construction Guide

THE INFILL ROADMAP

THESE 23 ACTIONS WILL HELP US NAVIGATE OUR WORI TO SUPPORT MORE AND BETTER INFILL ACROSS OUR ESTABLISHED NEIGHBOURHOODS.

KNOWLEDGE

11 Snapshot of existing conditions
12 Drainage information resource
13 Infill in infrastructure modeling





RULES

More garage and garden suites
 Narrower lots in RF1
 More row housing in RF3
 Mature Neighbourhood Overlay changes
 Transit oriented development zoning

where we are going

ED

A BRIGHT AND EXCITING FUTURE FOR INFILL IN EDMONTON.

PROCESS

- 19 Better notification letters
- 20 City Infill Team
- 21 Process for creative projects
- 22 Cost and time improvements
- 23 Clear and effective notification and consultation

Edmonton is growing and changing.

COLLABORATION

- 6 Infill Action Insight Group
- 7 Public tools and resources
- 8 Infill activities and events

11 11 11

11 II II


NI IN

- 9 Infill in Planning Academy
- 10 Pilot projects

8 B









Edmonto

APPROVED DEVELOPMENT PERMIT

RESIDENTIAL INFILL

12345-678 STREET NW



BUILDING TYPE

Single family detached home

CONTACT

Contractor Name (780) XXX-XXXX name@company.ca Applicant Name (780) XXX-XXXX name@company.ca

MORE INFORMATION APPROVED BY Call 311 The City of Edm City File # 123456789-001

APPROVED BY The City of Edmonton

Competition Brief

Infill Roadmap Update

75% Complete

	Sec. Buy Mill M.	APR	MAY	JUN	JUL	AUG	SEP	ост	NOV	DEC	JAN	FEB	MAR
1	Community Strategy	Compl	ete										2015 201
2	Infill Website	Compl	ete										
3	Visualization Tool	In Prog	gress										
4	Signs on Building Sites	Compl	ete	a d							P.T.		COR R
5	Good Neighbourhood Guide	Compl	ete										
6	Infill Action Insight Group	Compl	ete				1			1			
7	Public Tools and Resources	In Prog	gress		2								
8	Infill Events and Activities	In Prog	gress										-
9	Planning Academy	Compl	ete	2.11								1	
10	Pilot Projects	In Prog	gress										
11	Snapshot of Conditions	Compl	ete										151
12	Drainage Info Resource	Compl	ete			1000							1.
13	Infill Infrastructure Modeling	Compl	ete						222				
14	Garage and Garden Suites	Compl	ete							1			171
15	Narrow Lots of RF1	Compl	ete										
16	Row Housing in RF3	Comin	g Soon									200	
17	MNO Changes	In Prog	gress										
18	TOD Zoning	In Prog	gress						2.1			-	
19	Better Notification Letters	Compl	ete										
20	City Infill Team	Compl	ete		12		141						
21	Process for Creative Projects	Compl	ete			200							
22	Cost and Time Improvements	Compl	ete										
23	Clear and Effective Notification/Consult	Compl	ete								6		

What's the SKINNY?



What's the SKINNY?

The potential and promise of 0.002%



LESSONS LEARNED

GROWING PAINS



THOUGHTFUL PROCESS & DESIGN



CITY AS REFLECTION



NEXTUP? Nodes + Corridors



NEW FORMS



Cities everywhere are changing



We're growing up.





Edmonton

Infill Roadmap Update

75% Complete 23 ROADMAP ACTIONS TO IMPROVE INFILL IN EDMONTON



ROADMAP DETOURS

WATER PROTECTION Require Lot Grading Plans to be submitted at the same time as a development permit request.



LANDSCAPING

Encourage greenery by implementing requirement on redevelopment lots for trees and shrubs.

THE MANY WAYS WE SPEAK, LISTEN AND LEARN

COMMUNICATION



WEBSITE UPDATES





NEW PLAIN LANGUAGE DEVELOPMENT PERMIT LETTERS WORKING TOGETHER (COLLABORATION AND KNOWLEDGE)



CONVERSATION STARTER TOOLKIT

COMMUNITY INFILL PANEL, INFILL TEAM CREATION

PUBLIC TOOLS AND RESOURCE UPDATES

GOOD NEIGHBOUR GUIDE, DRAINAGE GUIDE, CONVERSATION GUIDE

RULES





MATURE NEIGHBOURHOOD OVERLAY REVIEW IN PROGRESS